# Geological Field









Trips and Maps

> 2020 Vol. 12 (1.2)



ISSN: 2038-4947

# Palaeoclimatic and palaeoenvironmental evolution of the Lower Pleistocene Arda River succession

8<sup>th</sup> International Brachiopod Congress – Milano, 11-14 September 2018 XX Congress of the Italian Palaeontological Society – Bologna, 19-21 May 2020

https://doi.org/10.3301/GFT.2020.02

Palaeoclimatic and palaeoenvironmental evolution of the Lower Pleistocene Arda River succession

G. Crippa - F. Felletti - C. Francou - M. Marini - G. Raineri - E. Taddei Ruggiero - D. Scarponi

# **GFT&M** - Geological Field Trips and Maps

Periodico semestrale del Servizio Geologico d'Italia - ISPRA e della Società Geologica Italiana Geol. F. Trips Maps, Vol.**12** No.1.2 (2020), 41 pp., 20 Figs. (<u>https://doi.org/10.3301/GFT.2020.02</u>)

#### Palaeoclimatic and palaeoenvironmental evolution of the Lower Pleistocene Arda River succession

8<sup>th</sup> International Brachiopod Congress – Milano, 11-14 September 2018 XX Congress of the Italian Palaeontological Society – Bologna, 19-21 May 2020

#### Gaia Crippa<sup>1</sup>, Fabrizio Felletti<sup>1</sup>, Carlo Francou<sup>2</sup>, Mattia Marini<sup>1</sup>, Gianluca Raineri<sup>3</sup>, Emma Taddei Ruggiero<sup>4</sup>, Daniele Scarponi<sup>5</sup>

<sup>1</sup> Dipartimento di Scienze della Terra 'A. Desio', Università degli Studi di Milano, Via Mangiagalli 34, 20133 Milano, Italy

<sup>2</sup> Museo Geologico Giuseppe Cortesi, Via Sforza Caolzio 57, 29014 Castell'Arquato, Italy

<sup>3</sup> Parco Regionale dello Stirone e del Piacenziano, Loc. Millepioppi, 43039 Salsomaggiore Terme, Italy

<sup>4</sup> Dipartimento di Scienze della Terra, dell'Ambiente e delle Risorse, Università di Napoli Federico II, Via Cinthia 21, 80126 Napoli, Italy

<sup>5</sup> Dipartimento di Scienze Biologiche, Geologiche e Ambientali, Università di Bologna, Piazza di Porta San Donato 1, 40126 Bologna, Italy

Corresponding Author e-mail address: gaia.crippa@unimi.it

Responsible Director Claudio Campobasso (ISPRA-Roma)

Editor in Chief Andrea Zanchi (Università di Milano-Bicocca)

Editorial Manager Valentina Campo (ISPRA-Roma) - corresponding manager, Silvana Falcetti (ISPRA-Roma), Fabio Massimo Petti (Società Geologica Italiana - Roma), Alessandro Zuccari (Società Geologica Italiana - Roma)

Associate Editors

- M. Berti (Università di Bologna), M. Della Seta (Sapienza Università di Roma),
- P. Gianolla (Università di Ferrara), G. Giordano (Università Roma Tre),
- M. Massironi (Università di Padova), M.L. Pampaloni (ISPRA-Roma),
- M. Pantaloni (ISPRA-Roma), M. Scambelluri (Università di Genova),

S. Tavani (Università di Napoli Federico II)

Technical Advisory Board for Geological Maps

- F. Capotorti (ISPRA-Roma), F. Papasodaro (ISPRA-Roma),
- D. Tacchia (ISPRA-Roma), S. Grossi (ISPRA-Roma),
- M. Zucali (University of Milano), S. Zanchetta (University of Milano-Bicocca),
- M. Tropeano (University of Bari)

Editorial Advisory Board

- D. Bernoulli, F. Ćalamita, W. Cavazza, F.L. Chiocci, R. Compagnoni,
- D. Cosentino, S. Critelli, G.V. Dal Piaz, P. Di Stefano, C. Doglioni,
- E. Erba, R. Fantoni, M. Marino, M. Mellini, S. Milli,
- E. Chiarini, V. Pascucci, L. Passeri, A. Peccerillo, L. Pomar,
- P. Ronchi, B.C. Schreiber, L. Simone, I. Spalla, L.H. Tanner, C. Venturini, G. Zuffa.

**Cover page Figure:** Outcrops along the Lower Pleistocene Arda River section.

ISSN: 2038-4947 [online]

#### http://gftm.socgeol.it/

The Geological Survey of Italy, the Società Geologica Italiana and the Editorial group are not responsible for the ideas, opinions and contents of the guides published; the Authors of each paper are responsible for the ideas, opinions and contents published.

Il Servizio Geologico d'Italia, la Società Geologica Italiana e il Gruppo editoriale non sono responsabili delle opinioni espresse e delle affermazioni pubblicate nella guida; l'Autore/i è/sono il/i solo/i responsabile/i.

2

geological field trips and maps 2020 - 12(1.2)

#### INDEX

#### Information

Abstract	4
Program summary	4
Safety	6
Cultural notes	6

#### **Excursion notes**

Geological setting	9
Palaeoclimatic setting	10

#### Itinerary

<b>STOP 1</b> : Base of the section (44°51′18.52″N, 9°52′26.7″E)13
<b>STOP 2</b> : <i>Arctica islandica</i> first occurrence (44°51′29.2″N, 9°52′35.9″)
<b>STOP 3</b> : Palaeoclimatic and palaeoenvironmental change (44°51'33.0"N, 9°52'39.3"E)21
<b>STOP 4</b> : Biocalcarenites: Viale Rimembranze outcrop (44°51′03.5″N, 9°52′10.8″E)27
<b>STOP 5</b> : Giuseppe Cortesi Geological Museum (44°51′05.2″N, 9°52′04.3″E)
References

ð

nfo

B

Q

₫.

0

### Abstract

The Arda River marine succession, cropping out in western Emilia (northern Italy) represents an excellent site to study past ecosystems dynamics in the frame of Early Pleistocene climate change and tectonic activity. This one-day excursion leads the participants to discover the palaeoclimatic and palaeoenvironmental evolution of the Lower Pleistocene Arda River marine section, unraveled through an integrated use of sedimentological, palaeoecological (molluscs and trace fossils) and geochemical tools. Upsection, the succession was deposited in progressively shallower water and colder climate during phases of advance of fan deltas affected by hyperpychal flows. It culminates at the top with clast supported alluvial conglomerates and freshwater/terrestrial biota indicating a sea level drop and the establishment of a continental environment. It is very rich in fossils: in the marine part molluscs, brachiopods, corals and echinoderms, besides well preserved trace fossils, are abundant; whereas in the continental part a mammal fauna and freshwater/terrestrial molluscs are occasionally found. Sclerochemical analyses undertaken on bivalve shells indicate that seawater temperature seasonality was the main variable of climate change within the study area during the Early Pleistocene. In particular, strong seasonality and low winter palaeotemperatures were assumed to be the main drivers for the widespread establishment of *Arctica islandica* populations in the palaeo-Adriatic Sea around 1.80 Ma. During the excursion not only fossils are shown, but also interesting biocalcarenitic bodies with a complex geometry cropping out in the town of Castell'Arguato. The excursion is complemented by the visit to the Giuseppe Cortesi geological and palaeontological museum, housing vertebrate and invertebrate fossil collections.

# **Key words**

Molluscs, Brachiopods, Facies analysis, palaeo-Adriatic, Calabrian, climate change

# **Program summary**

The medieval town of Castell'Arquato is located in northern Italy and it is easily reachable by car from Milan (1h 30) or Bologna (1h 40) (Fig. 1A). All the stops of this one-day field trip are within walking distance from the Castell'Arquato town centre. A free parking lot for cars and buses is available at the entrance of the town. The field trip consists of a half-day visit to river outcrops (Stops 1-3 in Fig. 1B), complemented by the visit to the Giuseppe Cortesi Geological Museum (Stop 5 in Fig. 1B). On the walk to the Geological Museum there

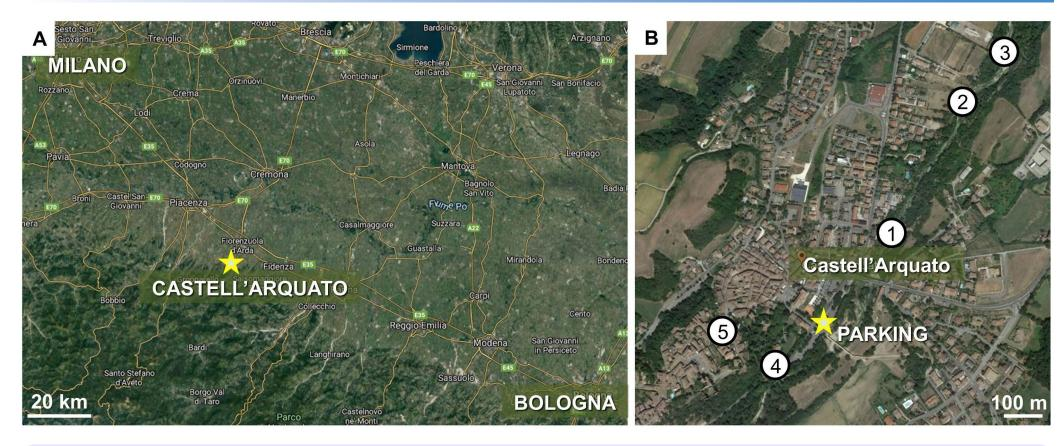


Fig. 1 - A) Location of the Castell'Arquato town with respect to Milano and Bologna. B) Main stops of the field trip.

is a stop to observe an additional outcrop, representing the bedrock on which Castell'Arquato was erected in medieval times (Stop 4 in Fig. 1B).

STOPS 1-3 – Participants walk along the Arda River looking at the Pleistocene marine succession exposed along its banks, which preserve fossiliferous beds deposited in progressively shallower water and colder climate, culminating with continental conglomerates and biota.

STOP 4 – The Viale Rimembranze outcrop shows a characteristic biocalcarenitic clinoform unit, cyclically recurrent in the Castell'Arquato basin. Here, its tripartite geometry is clearly observable.

STOP 5 – Participants visit the Giuseppe Cortesi Geological Museum and its rich palaeontological collections (macroinvertebrates, cetaceans and mammals).

3

-

Ð

0

i

# Safety

Participants walk on the riverbed for a short distance in a low-level water and this may be a slippery and rough path. Wellington boots or, alternatively, sport shoes (best if with ankle-support and good grip) are strongly recommended. An extra pair of shoes to be worn before and after the walk along the river is highly advised. There are also few outcrops with overhangs, in this case it is recommended to wear a helmet. For the visit to the Geological Museum participants walk up a steep path for about 15 minutes, stopping in the vicinity of a rocky cliff where you are advised to wear a helmet.

The best seasons for the visit are spring and autumn, winter and summer can be very cold or very hot, respectively. Sunscreen, sunglasses and a broad-brimmed hat but also something warm and light such as a fleece jacket are recommended; a lightweight waterproof jacket is also suggested in case of showers. The air might be dry, so beware of dehydration and bring at least a water bottle. Avoid scheduling the field trip after periods of heavy rain, as when the river level is high, the current is very strong.

The outcrops are located inside a regional natural park, therefore collecting fossils is forbidden. This also implies there is no need for hammering and bringing protective equipment (e.g., safety glasses and gloves etc.). Emergency telephone number in Italy is 112 (all services).

# **Cultural notes**

Castell'Arguato is a medieval town with numerous buildings which have remained the same since the 14<sup>th</sup> Century; two examples of historical architectures are the Giuseppe Cortesi Geological Museum and the medieval fortress of the Rocca Viscontea.

The Giuseppe Cortesi Geological Museum is housed in the sixteenth-century Ospitale Santo Spirito, an ancient hospice for pilgrims travelling to Rome in the Middle Ages (see Stop 5). Standing within the original town 9 boundaries, the building is important not only for its architecture, but also because it has preserved the only 3 example of porticoes connected to the street that survive in Castell'Arguato. The complex of the hospital is characterised by a loggia that overlooks the valley offering an impressive panoramic view of the plain extending as far as the Po River. The interior contains interesting frescoes in one vault of the main hall, which has retained 3 its original configuration and a fine coffered sixteenth-century polychrome wooden ceiling that adorns the room with the fireplace.



Fig. 2 - The Rocca Viscontea and the Castell'Arquato town.

The Rocca Viscontea dominates the Castell'Arguato town and the Arda valley, with its tower entirely made of laterizio brick (Fig. 2). Built under the domination of Luchino Visconti between 1342 and 1349, the fortress was then given to Scotti's family in 1404, subsequently to Filippo and Visconti. In 1466, it becomes a property of the Sforza's family until 1707, when it became part of the Duchy of Parma and Piacenza. The Rocca Viscontea is located on a formerly Roman military Castrum settlement (called *Quadratum*). It is an imposing building, composed by two connected structures and is dominated by the mastio (i.e. fortified tower). The high tower, an excellent observation point, was built for defensive and military purposes and has never become

a noble residence. Soaring on the village square it had the double function of defence against external enemies, with a strategically dominant position on the surrounding valley, and of control over the inhabitants.

The fortress is surrounded by a double row of walls: the lowest, which is also wider, covers two levels, where soldiers usually lived and where, in case of danger, the citizens could be sheltered; the highest wall, perpendicular to the other, was reserved for the garrison's command. Today the external perimeter structure and the four defensive towers remain.

i

geological field trips

and maps

2020

12(1.2

7

3

fo

Ð

3

The main entrance with a bridge, once a drawbridge, is located at the base of the great *mastio*. The *mastio* contains rooms connected to each other by a partly wooden and partly masonry staircase leading visitors to the top from which they can enjoy a fantastic and incomparable view from the Po valley to the Alps to the north, up to the Apennine ridge to the south, towards the sea.

In the nineteenth and twentieth centuries, up until the '60s, the Rocca Viscontea was used as a jail. In 1985 the Rocca Viscontea and the centre of Castell'Arguato were used as a movie set for "Ladyhawke" with Michelle Pfeiffer, Rutger Hauer and Mattew Broderick. Nowadays it is a museum of medieval history and culture.

# Hospitals

Ospedale di Fiorenzuola d'Arda, Viale Roma 29, 29017 Fiorenzuola d'Arda (PC); Tel: 0523 301111 Ospedale di Vaio Fidenza, Via Don Enrico Tincati 5, 43036 Vaio (PR); Tel: 0524 515111

# Other useful addresses

Museo Geologico Giuseppe Cortesi, Via Sforza Caolzio 57, 29014 Castell'Arguato, Italy; https://www. museogeologico.it/

Parco dello Stirone e del Piacenziano, Loc. Millepioppi, 43039 Salsomaggiore Terme, Italy;

http://www.parchidelducato.it/parco.stirone.piacenziano/pagina.php?id=75

IAT Ufficio Informazioni e Accoglienza Turistica, Piazza del Municipio, 29014 Castell'Arguato, Italy; http:// castellarguatoturismo.it/

# Credits and permissions

Figures 3, 5, 14, 15, 16 are reproduced (full or in part) with permission from Crippa G., Baucon A., Felletti F., Raineri G., Scarponi D. (2018) - A multidisciplinary study of ecosystem evolution through early Pleistocene climate change from the marine Arda River section, Italy. Quaternary Res., 89(2), 533-562. License Number: 4776940044095.

3 Figure 9 is reproduced in full with permission from Crippa G., Azzarone M., Bottini C., Crespi S., Felletti F., Marini M., Petrizzo M.R., Scarponi D., Raffi S., Raineri G. (2019) - Bio- and lithostratigraphy of lower Pleistocene marine successions in western Emilia (Italy) and their implications for the first occurrence of Arctica islandica 0 in the Mediterranean Sea. Quaternary Res., 92, 549-569. License Number: 4776940757740.

×

2

۲ S

0

3

0

**ct** 

Ω

S

## **Geological setting**

The Arda River stratigraphic section is located in northern Italy near the town of Castell'Arguato, at the foothills of the northern Apennines to the south of the Po Plain (Fig. 3). The northern Apennines are an orogenic wedge formed since the Oligocene as a result of the westward subduction of the Mesozoic Ligurian-Piedmont Ocean (Carminati Doglioni, 2012) beneath and Corsica-Sardinia microplate the and the collision with the Adria promontory. The formation of the orogenic wedge was accompanied with the establishment of a complex foreland basin system, which migrated towards the east and was filled by thick siliciclastic successions including foredeep turbidites sourced from the Alps (Cau et al., 2015).

The stratigraphic succession exposed along the Arda River belongs to the sedimentary fill of the Castell'Arquato basin,

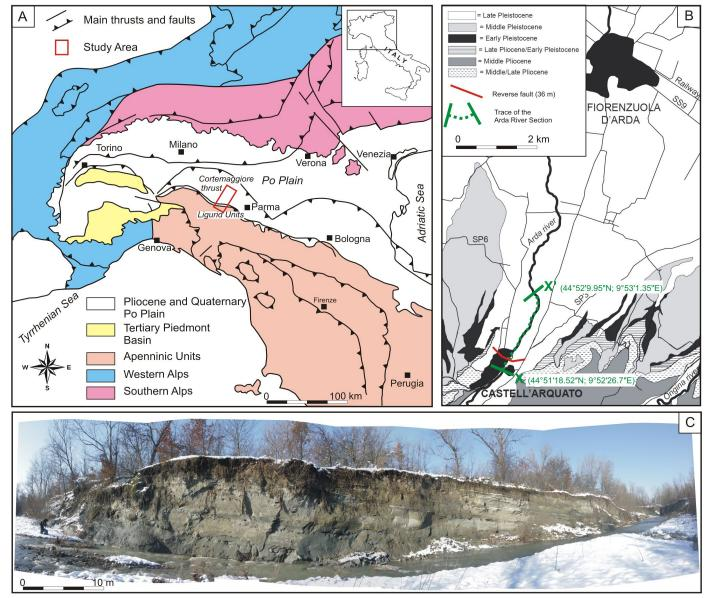


Fig. 3 - A) Geological sketch map of northern Italy showing the study area (red rectangle). B) Enlarged geological map of the Castell'Arquato basin showing the measured Arda River section. C) Photograph of a part of the outcrop along the Arda River. Crippa et al. (2018), reproduced with permission.

D × 0 C

7 S

0 3

3 0 C

Ω

S

developed since the Messinian (late Miocene) within the wedge-top depozone of the northern Apennine orogenic wedge, following the tectonic fragmentation of the Po Plain axial foredeep (Roveri and Taviani, 2003; Artoni et al., 2010; Fig. 3). Geographically, the Castell'Arguato basin represented the north-western continuation of the palaeo-Adriatic Sea, bounded to the north by the Salsomaggiore structure (one of the outermost thrust fronts of the Apennine orogenic wedge; Artoni et al., 2004, 2010) and to the south by the obducted units of the Ligurian-Piedmont Ocean (the Ligurides; Monegatti et al., 2001; Fig. 3A).

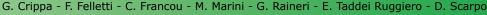
The Castell'Arguato sedimentary succession forms a monocline gently dipping towards the north-northeast (Monegatti et al., 2001) with only minor tectonic deformation, which allows the correlation of distant outcrops and subsurface equivalents with confidence (Monegatti et al., 2001; Cau et al., 2019; Crippa et al., 2019). The fill of the basin constitutes a large-scale transgressive regressive cycle of late Messinian to Holocene age, amenable to subdivision into four lower rank unconformity bounded units controlled by tectonics (Roveri and Taviani, 2003; Artoni et al., 2010), exposed at outcrop and recognized in the subsurface of the Po Plain and the central Adriatic Sea (Pieri, 1983; Ori et al., 1986; Ricci Lucchi, 1986). The basal part of the fill of the Castell'Arguato basin comprises deep sea sediments postdating the Messinian salinity crisis (Ceregato et al., 2007; Calabrese and Di Dio, 2009) which shallow upward, making transition to slope and shelfal facies deposits of the Pliocene-Early Pleistocene. In the Middle Pleistocene, this regressive trend culminated with the final 10 retreat of the sea and the establishment of a continental environment with vertebrate faunas, freshwater/ terrestrial molluscs and alluvial deposition (Cigala Fulgosi, 1976; Pelosio and Raffi, 1977; Ciangherotti et al., 1997; Esu, 2008; Esu and Girotti, 2015).

### **Palaeoclimatic setting**

The Early Pleistocene was a time interval characterised by climatic oscillations related to glacial/interglacial cycles (Fig. 4), causing several cooling events; these produced an increase in the ice cap thickness and large sea level drops (e.g., Clark et al., 2006; Sosdian and Rosenthal, 2009; Elderfield et al., 2012). The beginning and the end of this time interval correspond to two important palaeoclimatic events, respectively:

a) The intensification of the Northern Hemisphere Glaciation  $\sim 2.6-2.7$  Ma ago (Sosdian and Rosenthal, 2009; Hodell and Channell, 2016) which marks the onset of major glaciations in the Northern Hemisphere, with

Palaeoclimatic and palaeoenvironmental evolution of the Lower Pleistocene Arda River succession



geological field trips and maps 2020 - 12(1.2)

С Х

0 27

S

0

3

3

0 C

S

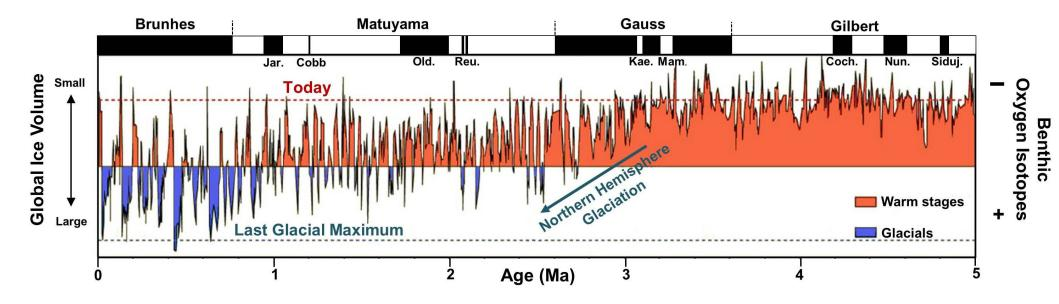


Fig. 4 - Climatic oscillations during the last 5 Ma. Jar: Jaramillo; Old: Olduvai; Reu: Reunion; Kae: Kaena; Mam: Mammoth; Coch: Cochiti; Nun: Nunivak; Siduj: Sidujfall. Modified from Tiedermann et al. (1994).

11 expansion of ice sheets recorded by an increase of ice rafted debris in the Atlantic Ocean and by a cooling of deep waters in the Atlantic Ocean (Shackleton et al., 1984) and the Mediterranean Sea (Thunell, 1979). However, according to Ghinassi et al. (2004), the Pliocene-Pleistocene deposits of the northern Apennine intermontane basins generally do not record clear signs of these climatic variations. The location and northsouth configuration of Italy, surrounded by warm seas, and the tectonic activity with rapid uplifts of parts of the Apennines may have contributed to a mitigation of these global climatic changes.

b) The Early-Middle Pleistocene Transition (1.4–0.4 Ma; Head and Gibbard, 2015) marking the onset of precession-driven Quaternary-style glacial-interglacial cycles (e.g., Clark et al., 2006; Ehlers and Gibbard, 2007; Sarnthein et al., 2009; Elderfield et al., 2012; Head and Gibbard, 2015). Its onset was accompanied by a decrease in sea surface temperatures in the North Atlantic (up to 9°C) and tropical-ocean upwelling regions, a decrease in CO<sub>2</sub> content in the atmosphere (Clark et al., 2006) and an increase in long-term average ice volume up to 50 m sea-level equivalent (Dwyer et al., 1995). The acme of the cooling is in correspondence of Marine Isotope Stage 22 (~0.9 Ma), which records the first large continental glaciation

Yes

in the Northern Hemisphere, characterised by a prominent and an unprecedented sea level fall of 120-140 m, similar in magnitude to that of the last glacial maximum (e.g., Muttoni et al., 2007; Head and Gibbard, 2015; Monesi et al., 2016).

The Mediterranean area was affected by these Pleistocene climate changes in both marine and continental settings (e.g., Bertini, 2010; Fusco, 2010; Scarponi et al., 2014; Combourieu-Nebout et al., 2015; Crippa et al., 2016a; Capraro et al., 2017; von Leesen et al., 2017). In the marine environment the most significant biotic events are represented by the disappearance of taxa of subtropical affinity and the occurrence of "northern quests". The latter are represented by taxa presently thriving at higher latitudes in the Northern Hemisphere, such as the bivalve Arctica islandica, which migrated into the Mediterranean Sea during glacial periods since the Calabrian (Early Pleistocene; Suess, 1883–1888; Raffi, 1986; Martínez-García et al., 2015). Major changes occurred also in the vegetation and in the vertebrate faunas of the Italian Peninsula (e.g., Azzaroli, 1995; Bertini, 2001; Fusco, 2010; Combourieu-Nebout et al., 2015). The Early Pleistocene is in fact characterised by floral alternations reflecting glacial and interglacial cycles (Bertini, 2003): arid and cool climatic conditions with open vegetation with herbaceous taxa indicative of steppe-like conditions and coniferous forests alternate with humid and warm-temperate climatic conditions with forest expansion of mesophilous deciduous taxa. 12 All these modifications in climate and vegetation affected large mammal assemblages with important turnovers in the Villafranchian mammal faunal communities (Palombo, 2007; Bona and Sala, 2016).

**ct** 

D e

2

### STOP 1 – Base of the section (44°51′18.52″N, 9°52′26.7″E)

A brief introduction to the geological setting of the northern Apennines and to the studied depositional system is given here. This stop focuses on the lower part of the measured stratigraphic succession (Fig. 5), cropping out along the Arda River and extending downstream of the bridge located at the entrance of the town of Castell'Arquato (northern Italy) towards north-northeast for nearly 2 km; the marine part, which is the subject of the present excursion, is 237 m thick and it is bounded at the top (44°52'9.95"N, 9°53'1.35"E) by continental conglomerates with vertebrate faunas (e.g., *Bison* sp., *Hippopotamus* sp., *Praemegaceros* sp., *Pseudodama farnetesis, Stephanorhinus hundsheimensis, Sus strozzii, Ursus dolinensis*; Bona and Sala, 2016) and freshwater/ terrestrial molluscs (e.g., *Pomatias elegans, Carychium tridentatum, Retinella olivetorum, Valvata cristata, Acroloxus lacustris, Gyraulus albus, Acicula lineolata;* Bagattini, 2014). A fault is present in the lowermost portion of the section, causing the repetition of the first 36 m of the succession (base at 44°51'18.52"N, 9°52'26.7"E).

Magnetostratigraphic (Monesi et al., 2016) and integrated biostratigraphic (calcareous nannofossil and foraminifera; Crippa et al., 2016a) data assign a Calabrian (Early Pleistocene) age, ranging from ~1.8 to 1.2 Ma, to the marine Arda River section. The biostratigraphic analysis identifies three nannofossil (CNPL7, CNPL8, and CNPL9) and one foraminiferal (*Globigerina cariacoensis*) biozones (Crippa et al., 2016a).

The succession represents a subaqueous extension of a fluvial system (Crippa et al., 2018, 2019), which formed in a tectonically active setting during phases of advance of fan deltas affected by high-density (hyperpycnal) flows linked to river floods. The hydrodynamic energy and the sedimentation rate are not constant along the section, as they are influenced by hyperpycnal flows discharging terrigenous sediments in the basin mainly supplied by an increase in Apennine uplift and erosion, especially after 1.80 Ma (Crippa et al., 2018). Lithofacies associations, trace fossils and molluscs key-taxa document a fully marine and well oxygenated environment overlain by alluvial conglomerates, suggesting a relative sea level fall and the establishment of a continental setting (Crippa et al., 2018). An overall regressive trend is recorded through the section, passing from a prodelta (Cycles 0–II) to a delta front (Cycles III–IV) to an intertidal zone setting (Cycle VII) (Fig. 5). Lower order transgressive and regressive cycles record shifts from lower foreshore-shoreface to offshore transition environments, with inferred water depths ranging between 5 and 50 m (Crippa et al., 2018).

Thus the overall regressive trend recorded through the Arda section during the Calabrian is the result of climate  $\checkmark$  deterioration (i.e., cooling; see afterwards Stops 2-3) coupled with regional tectonic activity.

#### Palaeoclimatic and palaeoenvironmental evolution of the Lower Pleistocene Arda River succession G. Crippa - F. Felletti - C. Francou - M. Marini - G. Raineri - E. Taddei Ruggiero - D. Scarponi

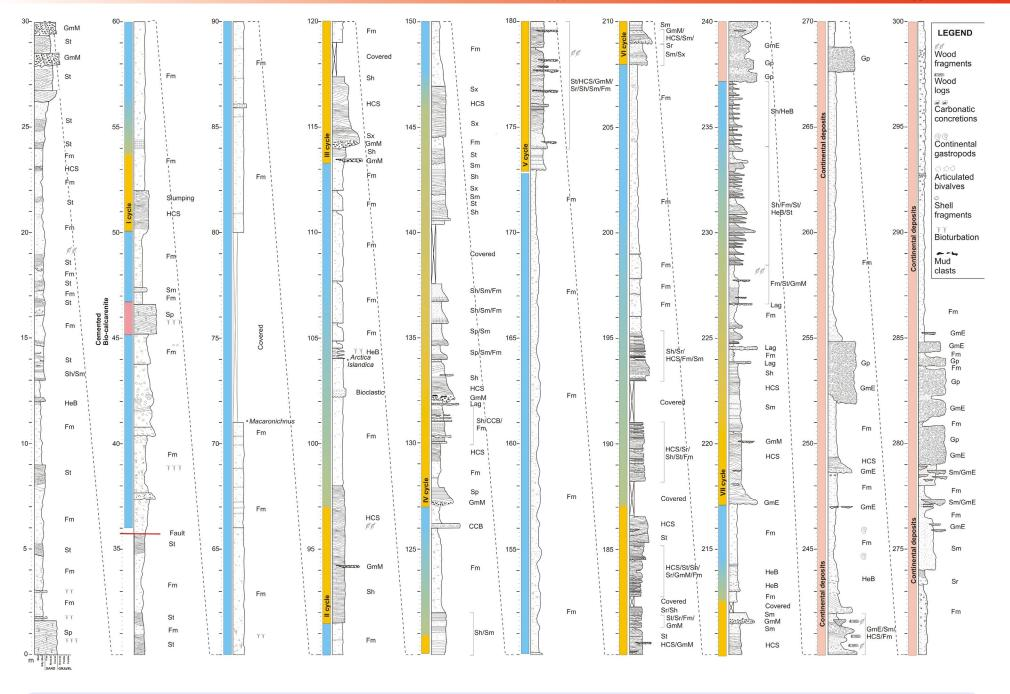


Fig. 5 - Stratigraphic log of the Arda River succession. Crippa et al. (2018), reproduced with permission.

**\_\_** 

n e

٦

-

<

The Arda River marine succession is thus an ideal setting where to study how seawater temperature seasonality varied during the Early Pleistocene using as a tool the fossil shells isotope composition. As observed in several studies (e.g., O'Neil et al., 1969; Schöne and Surge, 2012; Brocas et al., 2013; Schöne, 2013; Crippa et al., 2016a), bivalve and brachiopod shells are excellent archives for studies of past seawater conditions as they record the seasonal variations of the seawater in which they live with no or limited vital effect (e.g., Epstein et al., 1953; Grossman and Ku, 1986; Lécuyer et al., 2004; Brand et al., 2011; Royer et al., 2013; Brand et al., 2019). Bivalves and brachiopods form their calcium carbonate shells episodically, providing a sequential record of growth increments that can be analysed as an archive of geochemical proxies ( $\delta^{18}$ O,  $\delta^{13}$ C) and thus be used to reconstruct seasonal seawater temperature variations through sclerochemistry (Gröcke and Gillikin, 2008). However, it is important to check for any sign of possible diagenetic overprint that may alter the shell isotope composition. One of the most used and easily available screening method is the analysis of the shell microstructure at the Scanning Electron Microscope (e.g., Angiolini et al., 2009; Crippa, 2013; Crippa et al., 2016a, b; Ye et al., 2018; Crippa et al., 2020).

Based on this premise, a sclerochemical analysis was performed on a pristine specimen of *Glycymeris inflata* (Fig. 6), collected in the basal part of the section (42 m from the base) and predating the first occurrence of *Arctica islandica* (103.70 m) in the succession; the *G. inflata* shell records a low seasonality scenario in this part of the section (maximum seasonality excursion recorded by the shells:  $\delta^{18}O = 1.1\%$  corresponding to  $T_{excursion} = 4.7$  °C), documenting the background palaeoclimatic conditions before the successful establishment of the "northern guests" and the Apennine uplift (Crippa et al., 2016a).

### Main features to observe:

• Fossiliferous beds in fine grained massive sands and silts containing bivalves (e.g., *Glycymeris inflata, Glycymeris glycymeris, Aequipecten opercularis, Astarte fusca, Clausinella fasciata*), gastropods (e.g., *Diodora graeca, Capulus ungaricus*), brachiopods (*Terebratula terebratula*), corals (mainly *Flabellum* sp. and *Cladocora* sp.), and bryozoans (Fig. 7). Specimens are often articulated and well preserved, but disarticulated shells occur as well, suggesting within-habitat transport. An offshore transition-inner shelf setting (around 40 m of depth) characterised by normal marine conditions and winnowed by currents is suggested, as testified also by the presence of rheophile molluscs (e.g., *Glycymeris glycymeris, Astarte fusca, Clausinella fasciata*). This is the only part of the succession where brachiopods occur. Brachiopods are not rare in the Emilian successions, although the palaeoenvironmental conditions of the basin during the Pliocene-

tinerary

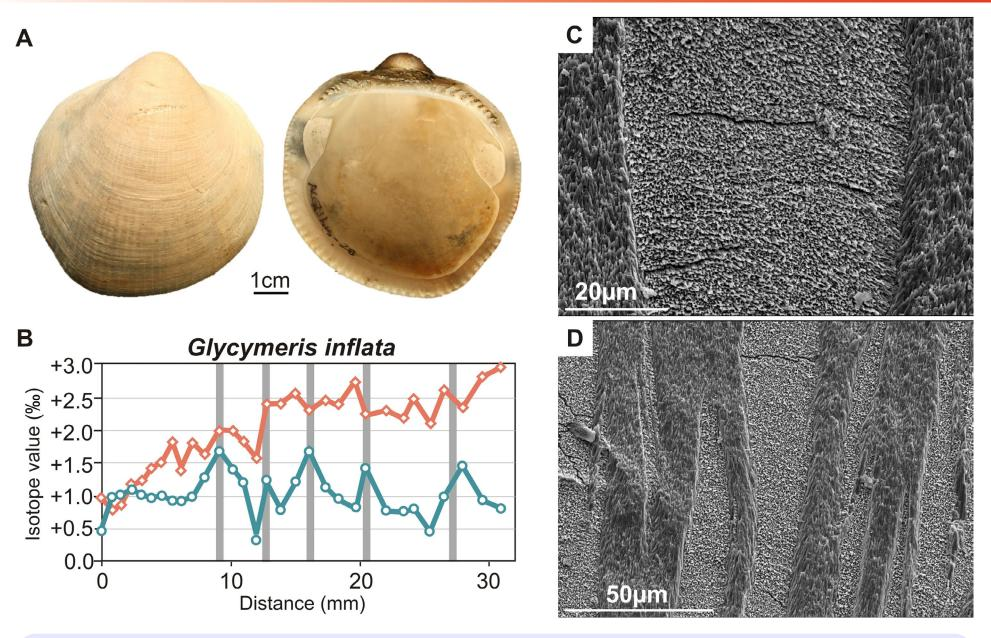



Fig. 6 - A) External and internal valve view of a right valve of a specimen of *Glycymeris inflata*. B)  $\delta^{18}$ O (blue) and  $\delta^{13}$ C (pink) data of a *Glycymeris inflata* shell from the base of the section. The position of the growth lines is represented by vertical grey bands (modified from Crippa et al., 2016a). C, D) SEM images of a pristine specimen of *Glycymeris inflata*, showing the outer shell layer made by crossed lamellae.



#### Fig. 7 - A, B) Fossiliferous beds occurring at the base of the section below the biocalcarenitic unit.

Pleistocene were not favorable to their proliferation. Neogene and Quaternary bathyal brachiopod species, which inhabited Southern Italian settings, are lacking in Western Emilian coeval marine successions. This is probably due to the less favorable environmental conditions of northern Italy (i.e., higher water turbidity, more fine-grained substrates respect to rocky settings; Gaetani and Saccà, 1984), but also to a different geological configuration of the study area lacking deep water settings during this time interval.

A biocalcarenite body at the base of the succession (Fig. 8), forming basinward-prograding wedges composed
of alternating well- or poorly cemented layers displaying intense bioturbation and dense accumulations of
reworked shells (see Stop 4 for a detailed description and interpretation). Here, aragonitic shell remains
show a high degree of degradation and diagenetic dissolution. The biocalcarenitic unit is embedded within
fine grained massive silty to muddy beds with sparse malacological content typical of muddy-detritic
and muddy substrates along the shelf. The most common species are Venus nux, Turritella tricarinata


geological field trips

and maps

2020

٦

<



*pliorecens, Naticarius stercusmuscarum* and *Pelecyora brocchii*, hence suggesting an offshore transition-inner shelf environment characterised by low hydrodynamic energy and episodic sedimentation.

• Facies related to flow lofting characterised by thin couplets of massive to laminated siltstones and mudstones with variable thickness from a few mm up to 100 cm, and marine bivalves in life position. This facies accumulated fine materials by normal settling when the hyperpycnal flow completely stopped.

# STOP 2 – Arctica islandica first occurrence (44°51′29.2″N, 9°52′35.9″)

The horizon recording the first occurrence of the "northern guest" bivalve *Arctica islandica* is situated at 103.70 m from the section base (Fig. 5). The first occurrence of the "northern guests" in the Mediterranean Sea has a historical importance, as this biotic event was considered one of the main criteria to define the Pliocene-Pleistocene boundary (Pelosio and Raffi, 1974; Aguirre and Pasini, 1985; Raffi, 1986), when placed at the former Global Stratotype Section and Point (GSSP) at Vrica (Calabria, Italy). Nowadays the Pliocene-Pleistocene boundary is set at 2.58 Ma at the base of the Gelasian Stage (e.g., Gibbard et al., 2010; Cohen et al., 2020).

Fig. 8 - A) Biocalcarenitic unit (46 m from the base of the section), displaying intense bioturbation. B) Detail of the biocalcarenitic unit.

tin

**D T** 

D T

According to Crippa et al. (2019) the oldest occurrence of *A. islandica* in the Mediterranean Sea is in the Arda and Stirone River successions (northern Italy), which based on biostratigraphic inferences is dated between 1.71 and 1.78 Ma. The authors, mapping the occurrence of *A. islandica* in Lower Pleistocene Mediterranean successions (Fig. 9), concluded that the lower Calabrian palaeoenvironmental conditions of the northern palaeo-Adriatic satisfied the ecological requirements for the establishment and the proliferation of the species such as a shallow water and sandy setting characterised by normal water salinity and high seawater seasonality; only subsequently (late Calabrian) this taxon successfully established also in southern Italy and in other areas of the Mediterranean Sea (Fig. 9).

Sclerochemical isotope analysis (Fig. 10) was performed on two specimens of *A. islandica* collected from the first occurrence bed of this taxa in the Arda succession (Crippa et al., 2016a). The results of the analysis suggest that the palaeo-Adriatic Sea was characterised by high seasonality (maximum seasonality excursion recorded by the shells:  $\delta^{18}O=3.3-3.7\%$  corresponding to  $T_{excursion}=14.4-16.0$  °C) and low winter palaeotemperatures (0.8-1.6 °C) at this time. The measured values are not comparable with those of the present day shallow northern Adriatic Sea, where the seasonal variation at 20-25 m depth is 7 °C and the minimum winter temperature is 9 °C (Fig. 3 in Zavatarelli et al., 1998). Indeed, the seasonal variation is higher and winter palaeotemperatures are lower than today for the *A. islandica* specimens collected at 103.70 m where water depth was inferred to be 20-25 m (Crippa et al., 2016a). The high seasonality recorded by these shells is mostly due to strong winter cooling, while summer temperatures remained relatively stable (Crippa et al., 2016a).

The cold and high seasonality event which triggered the recruitment, reproduction and the successful establishment of *A. islandica* in the Mediterranean Sea around 1.7-1.8 Ma represents a turning point in the palaeoclimatic regime of the region; this is also confirmed by Herbert et al. (2015) based on alkenone unsaturation. The authors observed a pronounced cooling at 2.09–2.05 Ma in the Mediterranean Sea, followed by an onset of multiple cold events starting from ~1.84 Ma. The climatic cooling along the Arda succession is also supported by the presence of *Macaronichnus* trace fossil at 94 m, considered a cold indicator (Crippa et al., 2018).

#### Main features to observe:

 Bed with the first occurrence of the "northern guest" bivalve A. islandica with disarticulated valves in silty to muddy lithologies, indicating an offshore transition environment characterised by low-energy and low sedimentation rate (Fig. 11).

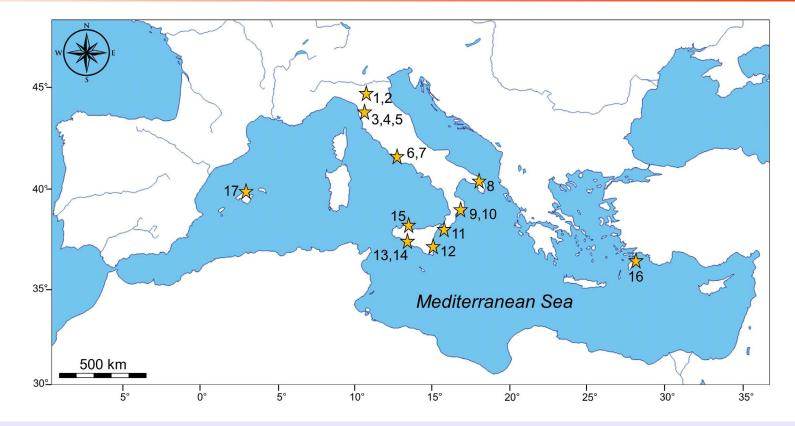
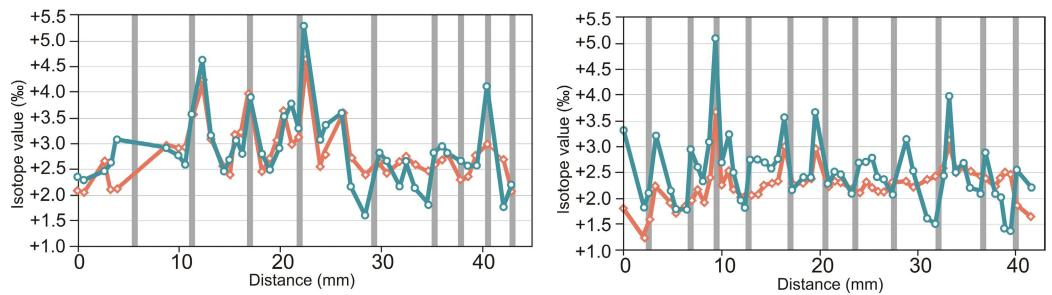


Fig. 9 - Map showing the Lower Pleistocene outcrops with *Arctica islandica* in the Mediterranean Sea. Subdivision of the Calabrian (Early Pleistocene) into three substages (Santernian [lower Calabrian], Emilian [middle Calabrian], and Sicilian [upper Calabrian]) according to Ruggieri and Sprovieri (1975, 1977). 1, Santerno Valley, Bologna, Santernian (Kukla et al., 1979); 2, Arda and Stirone Rivers, Piacenza and Parma, Santernian (Gunderson et al., 2012; Crippa and Raineri, 2015; Crippa et al., 2016a, 2018, 2019; Monesi et al., 2016); 3, Collesalvetti, Pisa, Santernian (Bedini et al., 1981); 4, Val Cecina, Livorno, Santernian (Gianelli et al., 1981; Sarti et al., 2007); 5, Pisa hills, Valdarno, Pisa, Santernian (Nencini, 1983; Sarti et al., 2008); 6, Monte Mario, Rome, middle-late Santernian (Faranda et al., 2007; Cosentino et al., 2009); 7, Tacconi quarry, Rome, Emilian (Malatesta and Zarlenga, 1994; Von Leesen et al., 2017); 8, Cutrofiano quarry, Lecce, Sicilian (Margiotta and Varola, 2007; Von Leesen et al., 2017); 9, Santa Maria di Catanzaro, Catanzaro, Emilian (Azzaroli et al., 1997 and reference therein); 10, Valle di Manche, Crotone, Sicilian (Capraro et al., 2015); 11, Monasterace, Reggio Calabria, late Emilian-Sicilian (Azzaroli et al., 1997); 2, Ogliastro quarry, Siracusa, Sicilian (Di Geronimo et al., 2000; Von Leesen et al., 2017); 13, Capo Rossello, Agrigento, Emilian (Azzaroli et al., 1997 and references therein; Caruso, 2004); 14, Belice Valley, Agrigento, Sicilian (Di Geronimo et al., 1997; 12, Ogliastro quarry, Palermo, Sicilian (Ruggieri et al., 1975, 1984; Buccheri, 1984); 16, Rhodes, Greece, Calabrian (Zacaria, 1968); 17, Mallorca, Spain, Sicilian (Pomar Gomá and Cuerda Barceló, 1979). Crippa et al. (2019), reproduced with permission.



Arctica islandica

Fig. 10 -  $\delta^{18}$ O (blue) and  $\delta^{13}$ C (pink) data of two Arctica islandica shells from the first occurrence bed (103.70 m). The position of the growth lines is represented by vertical grey bands. Modified from Crippa et al. (2016a).

Channel cutting (south-southwest to north-northeast) the main succession (92.50–98.30m) obliguely and discharging fresh water and sediments. This is supported by reworked fossil specimens, the abrupt changes in ichnofabric, the presence of mud clasts and of transported vegetal debris.

# STOP 3 – Palaeoclimatic and palaeoenvironmental change (44°51'33.0"N, 9°52'39.3"E)

A change in the palaeoclimate, palaeoenvironment and in the tectonic activity is observed in the Arda section starting from about 110 m upward (Cycles III–VII). In particular, as indicative of the ongoing tectonic activity, Crippa et al. (2016a, 2018) described an increase in terrigenous input and in nannofossil total abundance and composition. Specifically, the authors reported an increase in mean abundance of reworked Lower Cretaceous species from 135 m, likely deriving from the erosion of older sediments uplifted with the Apennine chain. Transported fossil assemblages, containing an ecologically mixed fauna with specimens showing poor preservation, become more frequent < from 110 m upward, suggesting a high-energy environment where high density flows triggered by river floods

**ct** 

3 ወ

Ð

w.



Fig. 11 - Bed with the first occurrence of Arctica islandica.

transport and mix skeletal remains different environments. from Also, low bioturbation ichnofabric indicates low salinity conditions in some beds, pointing to an increase in river discharge and thus an increase in water turbidity in the palaeo-Adriatic basin. The increase in the tectonic uplift and erosion of the Apennines after 1.80 Ma (e.g., Amorosi et al., 1996; Bartolini et al., 1996; Argnani et al., 1997, 2003; Dominici, 2001, 2004), the proximity to the coast, and possibly the climatic cooling of the Early Pleistocene may account for the 22 observed increase of hyperpychal flows in these cycles.

geological

field trips

and

maps

2020

12(1.2

**\_** 

3 **P** 

Ð

The results of sclerochemical stable isotope analyses (Fig. 12), performed on shells of species of *Glycymeris* nummaria and Arctica islandica, highlight also palaeoclimatic changes (Crippa et al., 2016a). The shells postdating the arrival of the "northern quests"

record a return to lower seasonal variations and higher seawater palaeotemperatures, similar to the background conditions recorded by *G. inflata* at the base of the section (Figs. 6 B; 12 D). Furthermore, an increasing trend in seasonality is recorded by both A. islandica and G. nummaria shells approaching the Early-Middle Pleistocene Transition and the beginning of continental glaciations in the Northern Hemisphere, but without a corresponding

https://doi.ora/10.3301/GFT.2020.02

Palaeoclimatic and palaeoenvironmental evolution of the Lower Pleistocene Arda River succession G. Crippa - F. Felletti - C. Francou - M. Marini - G. Raineri - E. Taddei Ruggiero - D. Scarponi

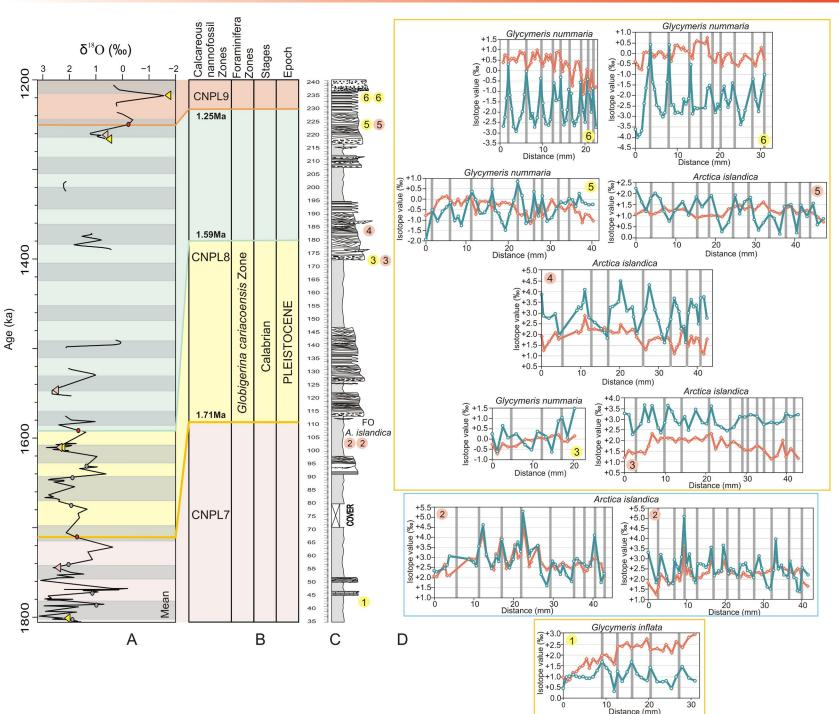
12 Fig. A) Mean  $\delta^{18}O$ curve obtained from whole shells oxygen isotope analyses performed on species Glycymeris, of Aequipecten and Arctica. Triangles represent the position of the shells sclerochemically analysed: *Glycymeris* in yellow, Arctica in pink. B) Calcareous nannofossil (following Backman et al., 2012) foraminifera and biostratigraphy of the Arda section. C) Simplified stratigraphic log of the section. D)  $\delta^{18}$ O (blue) and  $\delta^{13}C$  (pink) sclerochemical data of Glycymeris inflata, Arctica islandica and Glycymeris nummaria shells from the base to the top of the section. The position of the growth lines represented by is vertical grey bands. Modified from Crippa et al. (2016a).

w.

geological field trips and maps 2020 - 12(1.2)

23

itinerary



-

-

cooling of the mean seawater palaeotemperatures (Fig. 12 A). The influence of the Northern Hemisphere Glaciation on the Mediterranean climate, in particular on mean seawater palaeotemperatures, may have been locally mitigated by the Apennine uplift. Based on these data, Crippa et al. (2016a) concluded that the variation in seasonality represents a clear signal of progressive climate change in the Mediterranean Sea. An intensification of seasonality with constant mean palaeotemperatures has been recorded also in other time intervals (e.g., Ivany et al., 2000; Eldrett et al., 2009), promoting seasonality as an important variable during climate change. Also, the increase in seasonality is often associated with cold, rather than with warm climate conditions, as observed also in several studies spanning from the Cretaceous to the Holocene (e.g., Ivany et al., 2000; Pross and Klotz, 2002; Steuber et al., 2005; Ferguson et al., 2011; Hennissen et al., 2015); indeed, a large seasonal variability is needed for the existence and maintenance of polar ice sheets (Steuber et al., 2005). The observed increasing seasonality recorded by Arda River shells may have prepared the ground for the onset and establishment of eccentricitycontrolled waxing and waning of the Middle and Late Pleistocene continental glaciations (Crippa et al., 2016a).

#### Main features to observe:

- Fossiliferous beds; the Arda river succession contains a diversified fauna composed by 159 taxa (Crippa and Raineri, 2015), where bivalves are dominant, followed by gastropods, brachiopods, corals, serpulids, 74 echinoderms, scaphopods and barnacles (Fig. 13). Mainly life or neighborhood assemblages are present, although transported assemblages become more frequent from 110 m towards the top of the section. Trace fossils are also very abundant and well preserved (Fig. 14).
- Facies related to bed-load processes (Fig. 15) characterised by massive and cross-stratified (or crudely stratified) conglomerates supported by abundant coarse- to fine-grained sandstone matrix and mud clastsupported conglomerates. Lag deposits are represented by gravel carpets with bioclastic and coarse sandy matrix. This facies category includes coarse-grained sediments linked to shear/drag forces exerted by the overpassing hyperpychal flow over coarse-grained materials present on the flow bottom.
- Facies related to the collapse of suspended load composed of fine-grained sandstone strata with massive **ct** stratification, horizontal or hummocky cross stratification, tabular and oblique cross stratification and small-3 Φ scale cross lamination, often intercalated with flasers and massive mudstone beds (Fig. 16). Although Ð sedimentary structures are rarely disrupted by bioturbation, bedtops may be 100% bioturbated. This facies is characterised by fine grained sediments transported as suspended load, which form thick and complex < intervals that can be massive or display traction plus fallout sedimentary structures.

Palaeoclimatic and palaeoenvironmental evolution of the Lower Pleistocene Arda River succession G. Crippa - F. Felletti - C. Francou - M. Marini - G. Raineri - E. Taddei Ruggiero - D. Scarpon





Fig. 13 - A-E) Fossiliferous beds of the Arda marine succession, showing different shell accumulations, some of them nearly monospecific as the bed with *Chamelea gallina* (A) or *Ditrupa arietina* (E).

Carbonate cemented beds. Very fine-grained limestones forming lenticular or pinching and swelling and sometimes laminated beds up to 0.25 m thick, that have sharp bases and tops. These beds are predominately composed of a fine-grained matrix including calcareous microspheroids and organic matter, but their origin is currently not known.

Palaeoclimatic and palaeoenvironmental evolution of the Lower Pleistocene Arda River succession G. Crippa - F. Felletti - C. Francou - M. Marini - G. Raineri - E. Taddei Ruggiero - D. Scarpon



*Venus nux* beds. In these thick beds of fine-grained massive silts and clays Venus nux is the most abundant species, together with Acanthocardia paucicostata, Aporrhais pespelecani, Glossus humanus, Saccella commutata and Turritella tricarinata pliorecens. These beds also show a high bioturbation intensity, indicating low-energy settings with low or episodic sedimentation, reflecting the normal settling when the hyperpycnal flow completely stops or sedimentation in a distal portion of the delta system.

Fig. 14 - Well preserved trace fossils occurring in the Arda River succession. A) Macaronichnus ichnofabric. B) Ophiomorpha а robust constructional lining, with indicating high-energy conditions. C) Ophiomorpha preserved in cemented layers. D) Thalassinoides ichnofabric dominated by horizontal burrows filled by bioclastic sands. E) Lockeia ichnofabric. F) "Columnar burrow set". G) Ophiomorpha ichnofabric. Crippa et al. (2018), reproduced with permission.

geological field trips and maps

2020

12(1.2

26

https://doi.org/10.3301/GFT.2020.02

tinerar

#### STOP 4 – Biocalcarenites: Viale Rimembranze outcrop (44°51′03.5″N, 9°52′10.8″E)

The stop focuses on a biocalcarenitic body up to 10 m thick (MTP1 in Cau et al., 2019) that occurs at the base of the succession, near the town of Castell'Arquato. It reveals a complex internal architecture resulting




Fig. 15 - A-D) Facies related to bed-load processes including different coarsegrained deposits. From Crippa et al. (2018), reproduced with permission.

from a polyphasic development of a basinward-prograding wedge (northward prograding clinoforms) composed of alternating well- or poorly-cemented layers with dense accumulations of reworked shells (Fig. 17). It typically displays a tripartite geometry (Fig. 17A) consisting of different (1) topset, (2) bottomset and (3) foreset facies associations. (1) Topset horizontal strata are intensely bioturbated, and may contain abundant disarticulated skeletal remains and fragmented calcareous algae without a preferential organisation. As reported by Cau et al. (2019), these deposits enclose rich macrofaunal associations, herbivorous with abundant (Tricolia pullus, Diodora italica and *Emarginula* spp.) and epifaunal detritivorous gastropods (in particular Alvania (2)spp.). Bottomsets are characterised by dense accumulations of reworked

3

Ω

Ð



Fig. 16 - A-C) Facies related to collapse of suspended load including fine grained sediments. From Crippa et al. (2018), reproduced with permission.

shells (Crippa et al., 2018) mainly consisting of pectinid-dominated shell pavements (Fig. 17B) mostly showing concave-down orientation in a coarse- to medium-grained sandy matrix with planar lamination (Cau et al., 2019). (3) The foreset facies is characterised by weakly to well cemented clinoform beds showing oligotypical and poorly preserved horizons composed of mainly imbricate valves of *Anomia ephippium*, pectinids and ostreids associated with Ophiomorpha and Thalassinoides ichnotaxa (Cau et al., 2019). Bioturbation is pervasive in topset and bottomset beds, whereas foreset beds appear bipartite, with a lower division displaying physical structures (planar lamination, hummocky and swaley cross stratification, and trough cross-bedding in sets 15 to 40 cm thick with dip matching, or slightly diverging from, the dip of the clinoforms), grading upwards into a thoroughly bioturbated division. In the down-ramp part of this segment, packages of sigmoidal clinoforms locally alternate with packages of obligue clinoforms.


The internal geometry suggests that biocalcarenitic deposits (and their biological component) are formed during periods of decreased input of fine-grained terrigenous sediments (or sediment starved conditions) whose fossiliferous content indicates high energy levels in the shelf environments. Cau et al. (2019) suggest the presence of strong bottom reworking by wind-driven shelf currents (presumably generated by storm 🚽 events; see Massari and Chiocci, 2006) and affecting the shelf sea-bottom between 30 and 50 m water depth

n e

D T

<





during periods of reduced fluvial runoff and silting. These currents are responsible for winnowing of muddy deposits accumulated during previous periods of decrease in the intensity of bottom currents. Clinostratified (foreset) deposits record peak energy conditions (e.g., high-frequency storm events and/or winnowing by steady unidirectional currents) and indicate the full development of sandwave/dune fields in shelfal settings (Cau et al., 2019).

Massari and Chiocci (2006) describe the formation of very similar Pliocene-Quaternary basinward-prograding biocalcarenite wedges (detached from the shore and below the stormwave base) along the submerged margins of the Mediterranean area by means of processes of sediment reworking from a nearshore by pass zone and of storm-driven down-welling flow.

# STOP 5 – Giuseppe Cortesi Geological Museum (44°51'05.2"N, 9°52'04.3"E)

The civic Giuseppe Cortesi Geological Museum of Castell'Arquato was formally established in 1961, but the first register of visitors bears the date of May 1927 (Fig. 18). The civic fossil collections formed in the early decades of the twentieth century and were initially placed in the thirteenth-century Palazzo Pretorio, in a room housing the municipal archives. The collections were reorganised in 1961 in the

Fig. 17 - A) Biocalcarenitic body cropping out in Viale Rimembranze. It forms prograding wedges typically displaying intense bioturbation. Note (B) the dense accumulations of reworked shells.

tin



#### Fig. 18 - External and internal view of the Giuseppe Cortesi Geological Museum of Castell'Arquato.

Torrione Farnesiano, but with the acquisition of new cetaceans bones and macroinvertebrates discovered nearby, there was the need to find a more suitable location for the fossil materials. The museum was moved in 1991 in the historical building of the Ospitale Santo Spirito, which became its permanent home.

Although the museum is a local institution, it is also well known outside Italy because it preserves the remains of the abundant fossil fauna of the Piacenzian (Pliocene) stage. Since the late eighteenth century, the fossil record of the "Pliocene Sea" was brought to light in the clay and sandy sediments of the Apennines of Piacenza, and in particular along the steep walls of the calanchi and in incisions made by small streams such as the Nure, Chiavenna, Arda and Ongina Rivers. But already three centuries before, Leonardo da Vinci, who first recognised the organic origin of fossils, saw the shells collected in the Piacenza area while he was in Milan and his reference to these fossils, which he called *nicchi*, is shown in the celebrated Leicester Codex. Following Leonardo, many important



Fig. 19 - "The Gulf of the whales" room of the museum.

scientists were interested in the Pliocene sediments of the area, among which we can remember Giuseppe Cortesi, to whom the museum is dedicated, Giovanni Battista Brocchi, Georges Cuvier, Karl Mayer and Lorenzo Pareto.

houses a rich The museum documentation of the geological history of the Po basin. Outstanding among the collections are those of the local fossil molluscs and in particular the Vittorio Pighi collection, consisting of more than two thousand specimens both 31 considerable interest of scientifically and aesthetically, and the historic Odoardo Bagatti collection. The latter includes a large number of species of bivalves and gastropods as well as numerous other invertebrates, collected by Bagatti, a lawyer from Cremona, in the Piacenza province, between the end of 1800 and the beginning of 1900.

The importance and great variety of fossil specimens, especially concerning malacology, on various occasions aroused the interest of scholars, including Giovanni Battista Brocchi who in his "Conchiologia fossile subappennina" (1814) presented one of the best known collections of the European Tertiary, now preserved in the Natural History Museum of Milan, comprising several specimens from the Castell'Arguato area.

https://doi.org/10.3301/GFT.2020.02

geological

field trips and maps

2020

12(1.2)

**D T** 

ם ד

#### Palaeoclimatic and palaeoenvironmental evolution of the Lower Pleistocene Arda River succession G. Crippa - F. Felletti - C. Francou - M. Marini - G. Raineri - E. Taddei Ruggiero - D. Scarpor

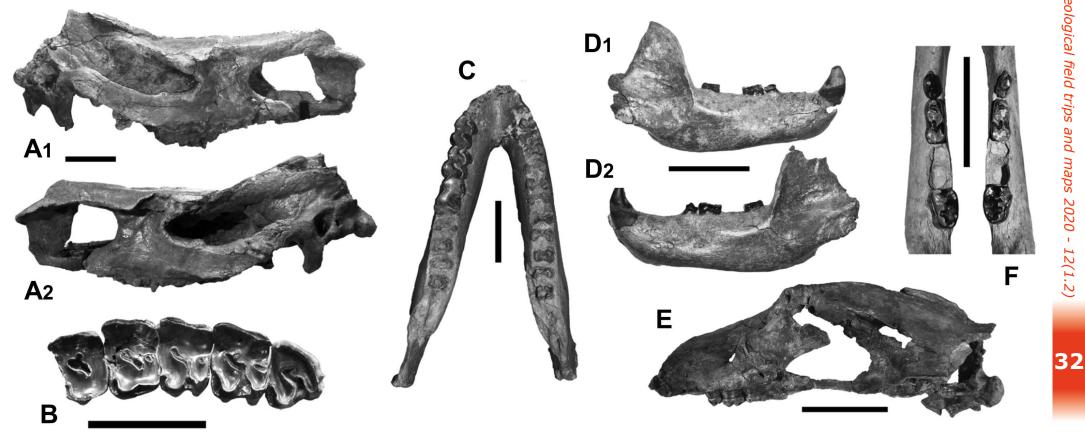


Fig. 20 - A-C) Stephanorhinus hundsheimensis from the Early Pleistocene of the Arda River; A) Skull, A<sub>1</sub> right view; A<sub>2</sub> left view; B) cheek teeth series; C) Mandible, occlusal view. D-F) Ursus rodei from the Early Pleistocene of the Arda River; D) Mandible in buccal view; E) Half skull, left view; F) Mandible in occlusal view. Scale bars: 10 cm. Modified from Bona and Sala (2016).

An important collection of brachiopods is also housed in the museum. The first studies on Neogene and Quaternary brachiopods in northern Italy date back to the 1800 and the beginning of the 1900. Sacco (1902) mainly analysed and described the fauna of the Ligurian Piedmont basin, whereas scarce information exists for the Emilian area, with the exceptions of the works of Brocchi (1814), Cocconi (1873) and Coppi (1881). < The most recent and important research on Emilian brachiopods have been undertaken by Borghi (2001) and

Bertolaso et al. (2009), whose studied specimens are housed in the Giuseppe Cortesi Geological Museum in Castell'Arquato (Fig. 18). Also a taxonomic revision of species of *Terebratula*, housed in the museum, has been performed by Taddei Ruggiero et al. (2019).

Also, of great interest and importance are the fossil remains of Pliocene whales and dolphins, displayed in the central room of the museum and found in the surrounding area of Castell'Arquato from the end of the eighteenth century (Fig. 19). Certainly, the event that has attracted a lot of interest in the museum has been the recovery in 1983 of a nearly complete whale skull of *Balaenoptera acutorostrata* in the calanchi of Rio Carbonari near Tabiano di Lugagnano, in the Piacenza province. The last major discovery has been the skeleton of a dolphin, found in 2009 in Montezago.

Among continental faunas, skeletal parts of Quaternary vertebrates, such as rhinoceroses, bears, wild boars, deer, bovids and Proboscidea, discovered since 2009 along the Arda River, are displayed in the museum rooms (Fig. 20). The collection includes also the mammal fauna from Quaternary floods in the Piacenza countryside near the Po River, which is particularly rich in the remains of *Bison, Elephas, Bos, Cervus* and *Equus*.

#### Acknowledgments

The Editor, the Associate Editor, M.A. Bitner and an anonymous reviewer are thanked for the useful comments and suggestions which improved the manuscript. We also thank all participants in the excursion and their stimulant field discussions.

#### References

Aguirre E. and Pasini G. (1985) - The Pliocene-Pleistocene boundary. Episodes, 8, 116-120.

- Amorosi A., Farina M., Severi P., Preti D., Caporale L., Di Dio G. (1996) Genetically related alluvial deposits across active fault zones: an example of alluvial fan-terrace correlation from the upper Quaternary of the Southern Po Basin Italy. Sediment. Geol., 102, 275-295.
- Angiolini L., Jadoul F., Leng M.J., Stephenson M.H., Rushton J., Chenery S., Crippa G. (2009) How cold were the Early Permian glacial tropics? Testing sea surface temperature using the oxygen isotope composition of rigorously screened brachiopod shells.
   J. Geol. Soc. London, 166, 933-945.
- Argnani A., Bernini M., Di Dio G.M., Papani G., Rogledi S. (1997) Stratigraphic record of crustal-scale tectonics in the Quaternary of the Northern Apennines (Italy). Il Quaternario, 10, 595-602.
- Argnani A., Barbacini G., Bernini M., Camurri F., Ghielmi M., Papani G., Rizzini F., Rogledi S., Torelli L. (2003) Gravity tectonics driven by Quaternary uplift in the Northern Apennines: insights from the La Spezia-Reggio Emilia geo-transect. Quatern. Int., 101-102, 13-26.
- Artoni A., Papani G., Rizzini F., Calderoni M., Bernini M., Argnani A., Roveri M., Rossi M., Rogledi S., Gennari R. (2004) The Salsomaggiore structure (Northwestern Apennine foothills, Italy): a Messinian mountain front shaped by masswasting products. GeoActa, 3, 107-128.
- Artoni A., Bernini M., Papani G., Rizzini F., Barbacini G., Rossi M., Rogledi S., Ghielmi M. (2010) Mass-transport deposits in confined wedge-top basins: surficial processes shaping the Messinian orogenic wedge of Northern Apennine of Italy. Ital. J. Geosci., 129, 101-118.
- Azzaroli A. (1995) The "*Elephant-Equus*" and the "End-Villafranchian" events in Eurasia. In: Vrba E.S., Denton G.H., Partridge T.C., Burckle L.H. (Eds.), Paleoclimate and Evolution, with Emphasis on Human Origins. Yale University Press, New Haven, 311-318.
- Azzaroli A., Colalongo M.L., Nakagawa H., Pasini G., Rio D., Ruggieri G., Sartoni S., Sprovieri R. (1997) The Pliocene-Pleistocene boundary in Italy. In: Van Couvering J.A. (Ed.), The Pleistocene Boundary and the Beginning of the Quaternary. Cambridge University Press, Cambridge, 141-155.
- Backman J., Raffi I., Rio D., Fornaciari E., Pälike H. (2012) Biozonation and biochronology of Miocene through Pleistocene calcareous nannofossils from low and middle latitudes. Newsl. Stratigr., 45(3), 221-244.
- Bagattini C. (2014) Studio sistematico e paleoecologico della malacofauna continentale pleistocenica del Torrente Arda (Piacenza). Unpublished master thesis, University of Milan, 197 pp.
- Bartolini C., Caputo R., Pieri M. (1996) Pliocene–Quaternary sedimentation in the Northern Apennine Foredeep and related denudation. Geol. Mag., 133, 255-273.
- Bedini E., Bertolini N., Braschi S., Cotrozzi S., Gani P., Niccoli M.A. (1981) Stratigrafia paleomagnetica di serie quaternarie e comparsa dell'*Arctica islandica* nella zona di Collesalvetti (Pisa). Geogr. Fis. Din. Quat., 4, 135-137.

Π

Ē

0

0

Ω

S

- Bertini A. (2001) Pliocene climatic cycles and altitudinal forest development from 2.7 Ma in the Northern Apennines (Italy): evidence from the pollen record of the Stirone Section (5.1 to 2.2 Ma). Geobios-Lyon, 34, 253-265.
- Bertini A. (2003) Early to Middle Pleistocene changes of the Italian flora and vegetation in the light of a chronostratigraphic framework. Il Quaternario, 16(1), 19-36.
- Bertini A. (2010) Pliocene to Pleistocene palynoflora and vegetation in Italy: state of the art. Quatern. Int., 225, 5-24.
- Bertolaso L., Borghi E., García-Ramos D. (2009) Brachiopodi Neogenici e Pleistocenici dell'Emilia (Parte Seconda). Parva Naturalia, 8, 3-42.
- Bona F. and Sala B. (2016) Villafranchian-Galerian mammal faunas transition in South- Western Europe. The case of the late early Pleistocene mammal fauna of the Frantoio locality, Arda River (Castell'Arquato, Piacenza, Northern Italy). Geobios-Lyon, 49, 329-347.
- Borghi E. (2001) Osservazioni sui Brachiopodi neogenici e pleistocenici dell'Emilia. Parva Naturalia, 45-81.
- Brand U., Logan A., Bitner M.A., Griesshaber E., Azmy K., Buhl D. (2011) What is the ideal proxy of Palaeozoic seawater chemistry?. Mem. Assoc. Australas. Palaeontol., 41, 9-24.
- Brand U., Bitner M.A., Logan A., Azmy K., Crippa G., Angiolini L., Colin P., Griesshaber E., Harper E.M., Taddei Ruggiero E., Häussermann V. (2019) - Brachiopod-based oxygen-isotope thermometer: update and review. Riv. It. Paleont. Strat., 125(3), 775-787.
- Brocas W.M., Reynolds D.J., Butler P.G., Richardson C.A., Scourse J.D., Ridgway I.D., Ramsay K. (2013) The dog cockle, *Glycymeris glycymeris* (L.), a new annually-resolved sclerochronological archive for the Irish Sea. Palaeogeogr. Palaeoclimatol. Palaeoecol., 373, 133-140.
- Brocchi G.B. (1814) Conchiologia fossile subappennina. 2 vol. of 712 pp. Stamperia Reale, Milano.
- Buccheri G. (1984) Pteropods as climatic indicators in quaternary sequences: A Lower-Middle Pleistocene sequence outcropping in Cava Puleo (Ficarazzi, Palermo, Italy). Palaeogeogr. Palaeoclimatol. Palaeoecol., 45, 75-86.
- Calabrese L. and Di Dio G. (2009) Note Illustrative della Carta Geologica d'Italia alla scala 1: 50.000, F. 180 Salsomaggiore Terme, 112 pp. S.EL.CA, Firenze.
- Capraro L., Macrì P., Scarponi D., Rio D. (2015) The lower to Middle Pleistocene Valle di Manche section (Calabria, Southern Italy): state of the art and current advances. Quatern. Int., 383, 36-46.
- Capraro L., Ferretti P., Macri P., Scarponi D., Tateo F., Fornaciari E., Bellini G., Dalan G. (2017) The Valle di Manche section (Calabria, Southern Italy): A high resolution record of the Early-Middle Pleistocene transition (MIS 21-MIS 19) in the Central Mediterranean. Quaternary Sci. Rev., 165, 31-48.
- Carminati E. and Doglioni C. (2012) Alps vs. Apennines: the paradigm of a tectonically asymmetric Earth. Earth-Sci. Rev., 112, 67-96.
- Caruso A. (2004) Climatic changes during late Pliocene and early Pleistocene at Capo Rossello (Sicily, Italy): response from planktonic foraminifera. In: Coccioni R., Galeotti S., Lirer F. (Eds.), Proceedings of the First Italian Meeting on Environmental

Micropaleontology, Urbino, Italy, June 4–6, 2002. Grzybowski Foundation Special Publication 9. Grzybowski Foundation, Kraków, Poland, 17-36.

- Cau S., Franchi F., Roveri M., Taviani M. (2015) The Pliocene age Stirone River hydrocarbon chemoherm complex (Northern Apennines, Italy). Mar. Petrol. Geol., 66, 582-595.
- Cau S., Laini A., Monegatti P., Roveri M., Scarponi D., Taviani M. (2019) Palaeoecological anatomy of shallow-water Plio-Pleistocene biocalcarenites (northern Apennines, Italy). Palaeogeogr. Palaeoclimatol. Palaeoecol., 514, 838-851.
- Ceregato A., Raffi S., Scarponi D. (2007) The circalittoral/bathyal in the Middle Pliocene of Northern Italy: the case of the Korobkovia oblonga–Jupiteria concava paleocommunity type. Geobios-Lyon, 40, 555-572.
- Ciangherotti A.D., Crispino P., Esu D. (1997) Paleoecology of the non-marine molluscs of the Pleistocene Stirone River sequence (Emilia, Northern Italy). Boll. Soc. Paleontol. Ital., 36, 303-310.
- Cigala Fulgosi F. (1976) Dicerorhinus hemitoechus (Falconer) del post-Villafranchiano fluvio lacustre del T. Stirone (Salsomaggiore, Parma). Boll. Soc. Paleontol. Ital., 15, 59-72.
- Clark P.U., Archer D., Pollard D., Blum J.D., Rial J.A., Brovkin V., Mix A.C., Pisias N.G., Roy M. (2006) The middle Pleistocene transition: characteristics, mechanisms, and implications for long-term changes in atmospheric pCO<sub>2</sub>. Quaternary Sci. Rev., 25, 3150-3184.
- Cocconi G. (1873) Enumerazione sistematica dei Molluschi del Miocene e del Pliocene delle Provincie di Parma e Piacenza. Ed. Gamberini e Parmeggiani, Bologna.
- Cohen K.M., Harper D.A.T., Gibbard P.L. (2020) ICS International Chronostratigraphic Chart 2020/01. International Commission 36 on Stratigraphy, IUGS. www.stratigraphy.org.
- Combourieu-Nebout N., Bertini A., Russo-Ermolli E., Peyron O., Klotz S., Montade V., Fauquette S., Allen J., Fusco F., Goring S., Huntley B., Joannin S., Lebreton V., Magri D., Martinetto E., Orain R., Sadori L. (2015) - Climate changes in the central Mediterranean and Italian vegetation dynamics since the Pliocene. Rev. Palaeobot. Palyno., 218, 127-147.

Coppi E. (1881) - Paleontologia modenese e guida al paleontologo con nuove specie. Tipografia Soliani, Modena.

- Cosentino D., Cipollari P., Di Bella L., Esposito A., Faranda C., Giordano G., Gliozzi E., Mattei M., Mazzini I., Porreca M., Funiciello R. (2009) - Tectonics, sea-level changes and palaeoenvironments in the early Pleistocene of Rome (Italy). Quaternary Res., 72, 143-155.
- Crippa G. (2013) The shell ultrastructure of the genus *Glycymeris* Da Costa, 1778: a comparison between fossil and recent specimens. Riv. Ital. Paleontol. Strat., 119, 387-399.
- Crippa G. and Raineri G. (2015) The genera *Glycymeris, Aequipecten* and *Arctica*, and associated mollusk fauna of the Lower Pleistocene Arda River section (Northern Italy). Riv. Ital. Paleontol. Strat., 121, 61-101.
- Crippa G., Angiolini L., Bottini C., Erba E., Felletti F., Frigerio C., Hennissen J.A.I., Leng M.J., Petrizzo M.R., Raffi I., Raineri G., Stephenson M.H. (2016a) - Seasonality fluctuations recorded in fossil bivalves during the early Pleistocene: Implications for climate change. Palaeogeogr. Palaeoclimatol. Palaeoecol., 446, 234-251.

Π

3

0

S

- Crippa G., Ye F., Malinverno C., Rizzi A. (2016b) Which is the best method to prepare invertebrate shells for SEM analysis? Testing different techniques on recent and fossil brachiopods. Boll. Soc. Paleontol. Ital., 55, 111-125.
- Crippa G., Baucon A., Felletti F., Raineri G., Scarponi D. (2018) A multidisciplinary study of ecosystem evolution through early Pleistocene climate change from the marine Arda River section, Italy. Quaternary Res., 89(2), 533-562.
- Crippa G., Azzarone M., Bottini C., Crespi S., Felletti F., Marini M., Petrizzo M.R., Scarponi D., Raffi S., Raineri G. (2019) Bio- and lithostratigraphy of lower Pleistocene marine successions in western Emilia (Italy) and their implications for the first occurrence of *Arctica islandica* in the Mediterranean Sea. Quaternary Res., 92, 549-569.
- Crippa G., Pasinetti G., Dapiaggi M. (2020) How did the carrier shell *Xenophora crispa* (König, 1825) build its shell? Evidence from the Recent and fossil record. Lethaia in press. https://doi.org/10.1111/let.12367.
- Di Geronimo I., Costa B., La Perna R., Randazzo G., Rosso A., Sanfilippo R. (1994) The Pleistocene "Casa Catarinicchia" section (Belice, SW Sicily). Boll. Soc. Paleontol. Ital., 2, 93-115.
- Di Geronimo I., Di Geronimo R., La Perna R., Rosso A., Sanfilippo R. (2000) Cooling evidence from Pleistocene shelf assemblages in SE Sicily. In: Hart M.B. (Ed.), Climates: Past and Present. Geological Society of London, Special Publications, 181, 113-120.
- Dominici S. (2001) Taphonomy and paleoecology of shallow marine macrofossil assemblages in a collisional setting (late Pliocene–early Pleistocene, western Emilia, Italy). Palaios, 16, 336-353.
- Dominici S. (2004) Quantitative taphonomy in sandstones from an ancient fan delta system (Lower Pleistocene, Western Emilia, Italy). Palaios, 19, 193-205.
- Dwyer G.S., Cronin T.M., Baker P.A., Raymo M.E., Buzas J.S., Correge T. (1995) North Atlantic deepwater temperature change during late Pliocene and late Quaternary climatic cycles. Science, 270, 1347-1351.
- Ehlers J. and Gibbard P.L. (2007) The extent and chronology of Cenozoic global glaciation. Quatern. Int., 164, 6-20.
- Elderfield H., Ferretti P., Greaves M., Crowhurst S., McCave I.N., Hodell D., Piotrowski A.M. (2012) Evolution of ocean temperature and ice volume through the Mid- Pleistocene climate transition. Science, 337 (6095), 704-709.
- Eldrett J.S., Greenwood D.R., Harding I.C., Huber M. (2009) Increased seasonality through the Eocene to Oligocene transition in northern high latitudes. Nature, 459, 969-973.
- Epstein S., Buchsbaum R., Lowenstam H.A., Urey H.C. (1953) Revised carbonate water isotopic temperature scale. Bull. Geol. Soc. Am., 64, 1315-1326.
- Esu D. (2008) A new species of *Tanousia* Servain (Gastropoda, Hydrobiidae) from the Early Pleistocene of Emilia-Romagna (Northern Italy). Boll. Soc. Paleontol. Ital. 47, 45-49.
- Esu D. and Girotti O. (2015) *Melanopsis wilhelmi* n. sp. and *Valvata ducati* n. sp., two new Pleistocene gastropods from a section of the Stirone River (Emilia, North Italy). Archiv für Molluskenkunde, 144, 149-154.
- Faranda C., Gliozzi E., Mazzini I. (2007) Palaeoenvironmental evolution of the Plio-Pleistocene Monte Mario succession (Rome, Italy) inferred from ostracod assemblages. Riv. Ital. Paleontol. Strat., 113, 473-485.
- Ferguson J.E., Henderson G.M., Fa D.A., Finlayson J.C., Charnley N.R. (2011) Increased seasonality in the Western Mediterranean during the last glacial from limpet shell geochemistry. Earth Planet. Sc. Lett., 308 (3-4), 325-333.

Ω

Π

0

() () ()

- Fusco F. (2010) *Picea* + *Tsuga* pollen record as a mirror of oxygen isotope signal? An insight into the Italian long pollen series from Pliocene to Early Pleistocene. Quatern. Int., 225, 58-74.
- Gaetani M. and Saccà D. (1984) Brachiopodi batiali nel Pliocene e Pleistocene di Sicilia e Calabria. Riv. Ital. Paleontol. Strat., 90 (3), 407-458.
- Garilli V. (2001) Segnalazione di *Trichotropis borealis* Broderip & Sowerby, 1829 (Mollusca Gastropoda) nella sezione pleistocenica di "case Catarinicchia" (Sicilia sud occidentale). Naturalista Siciliano, 25, 45-52.
- Ghinassi M., Magi M., Sagri M., Singer B.S. (2004) Arid climate 2.5 Ma in the Plio-Pleistocene Valdarno Basin (Northern Apennines, Italy). Palaeogeogr. Palaeoclimatol. Palaeoecol., 207(1), 37-57.
- Giannelli L., Mazzanti R., Mazzei R., Salvatorini G. (1981) I sedimenti del Pliocene e del Pleistocene inferiore della zona compresa fra Riparbella e Bibbona (Province di Pisa e Livorno). Boll. Soc. Geol. It., 100, 41-56.
- Gibbard P.L., Head M.J., Walker M.J. (2010) Formal ratification of the Quaternary System/Period and the Pleistocene Series/ Epoch with a base at 2.58 Ma. J. Quaternary Sci., 25, 96-102.
- Gröcke D.R. and Gillikin D.P. (2008) Advances in mollusc sclerochronology and sclerochemistry: tools for understanding climate and environment. Geo-Mar. Lett., 28 (5-6), 265-268.
- Grossman E.L. and Ku T.L. (1986) Oxygen and carbon isotope fractionation in biogenic aragonite temperature effects. Chem. Geol., 59, 59-74.
- Gunderson K.L., Kodama K.P., Anastasio D.J., Pazzaglia F.J. (2012) Rock-magnetic cyclostratigraphy for the Late Pliocene–Early Pleistocene Stirone section, Northern Apennine mountain front, Italy. In: Jovane L., Herrero-Bervera E., Hinnov L.A., Housen B. (Eds.), Magnetic Methods and the Timing of Geological Processes. Geological Society of London Special Publication, 373, 309-323.
- Head M.J. and Gibbard P.L. (2015) Early-Middle Pleistocene transitions: Linking terrestrial and marine realms. Quatern. Int., 389, 7-46.
- Hennissen J.A., Head M.J., De Schepper S., Groeneveld J. (2015) Increased seasonality during the intensification of Northern Hemisphere glaciation at the Pliocene–Pleistocene boundary ~ 2.6 Ma. Quaternary Sci. Rev., 129, 321-332.
- Herbert T.D., Ng G., Peterson L.C. (2015) Evolution of Mediterranean sea surface temperatures 3.5–1.5 Ma: regional and hemispheric influence. Earth Planet. Sc. Lett., 409, 307-318.
- Hodell D. and Channell J. (2016) Mode transitions in Northern Hemisphere glaciation: co-evolution of millennial and orbital variability in Quaternary climate. Clim. Past., 12 (9), 1805-1828.
- Ivany L.C., Patterson W.P., Lohmann K.C. (2000) Cooler winters as a possible cause of mass extinctions at the Eocene/Oligocene boundary. Nature, 407, 887-890.
- Kukla G., Collins B.P., Bender M.L. (1979) Radiometric age of the *Arctica islandica* boundary in Italy: 2 my. Annales Géologiques des Pays Helléniques, 699-709.
- Lécuyer C., Reynard B., Martineau F. (2004) Stable isotope fractionation between mollusc shells and marine waters from Martinique Island. Chem. Geol., 213(4), 293-305.

Ē

-

0

0

() () ()

- Malatesta A. and Zarlenga F. (1994) Nota aggiuntiva alla malacofauna pleistocenica della Cava Tacconi nei pressi di Pomezia (Roma). II Quaternario, 7, 65-68.
- Margiotta S. and Varola A. (2007) Il paleosito di Cutrofiano (Salento), proposta per l'istituzione di un parco-museo. Atti della Società Toscana di Scienze naturali-Memorie, Serie A, 112, 1-8.
- Martínez-García B., Rodríguez-Lázaro J., Pascual A., Mendicoa J. (2015) The "northern guests" and other palaeoclimatic ostracod proxies in the late Quaternary of the Basque basin (S bay of Biscay). Palaeogeogr. Palaeoclimatol. Palaeoecol., 419, 100-114.
- Massari F. and Chiocci F. (2006) Biocalcarenite and mixed cool-water prograding bodies of the Mediterranean Pliocene and Pleistocene: architecture, depositional setting and forcing factors. In: Pedley H.M. and Carannante G. (Eds.), Cool-Water Carbonates: depositional system and palaeoenvironmental controls. Geological Society of London Special Publications, 255, 95-120.
- Monegatti P., Raffi S., Roveri M., Taviani M. (2001) One day trip in the outcrops of Castell'Arquato Plio–Pleistocene Basin: from the Badlands of Monte Giogo to the Stirone River. Paleobiogeography and Paleoecology 2001 International Conference, Excursion Guidebook, Università di Parma, Parma, Italy, 26 pp.
- Monesi E., Muttoni G., Scardia G., Felletti F., Bona F., Sala B., Tremolada F., Francou C., Raineri G. (2016) Insights on the opening of the Galerian mammal migration pathway from magnetostratigraphy of the Pleistocene marine–continental transition in the Arda River section (northern Italy). Quaternary Res., 86, 220-231.
- Muttoni G., Ravazzi C., Breda M., Pini R., Laj C., Kissel C., Mazaud A., Garzanti E. (2007) Magnetostratigraphic dating of an intensification of glacial activity in the southern Italian Alps during Marine Isotope Stage 22. Quaternary Res., 67(1), 161-173.
- Nencini C. (1983) Il passaggio Plio-Pleistocene e i sedimenti pliocenici e pleistocenici delle colline di Monte Castello (Pisa). Boll. Soc. Geol. It., 102, 391-398.
- O'Neil J.R., Clayton R.N., Mayeda T.K. (1969) Oxygen isotope fractionation in divalent metal carbonates. J. Chem. Phys., 51, 5547-5558.
- Ori G.G., Roveri M., Vannoni F. (1986) Plio-Pleistocene sedimentation in the Apenninic-Adriatic foredeep (Central Adriatic Sea, Italy). Int. As. Sed., 8, 183-198.
- Palombo M.R. (2007) What is the boundary for the Quaternary period and Pleistocene epoch? The contribution of turnover patterns in large mammalian complexes from north-western Mediterranean to debate. Quaternaire, 18(1), 35-53.
- Pelosio G. and Raffi S. (1974) Osservazioni su *Arctica islandica* ed altri lamellibranchi del Calabriano dell'Emilia occidentale. Ateneo Parmense, Acta Naturalia, 10, 347-367.
- Pelosio G. and Raffi S. (1977) Preliminary remarks on mollusc assemblages of the Stirone river Pleistocene series (Parma Province, Northern Italy). In: Bowen D.Q. (Ed.), X INQUA Congress Excursion Guides Vol. X. International Union for Quaternary Research, Birmingham, England, 1–19.
- Pieri M. (1983) Three seismic profiles through the Po Plain. In: Bally A.W. (Ed.), Seismic Expression of Structural Styles. American Association of Petroleum Geologists, Studies in Geology Series 15. The American Association of Petroleum Geologists, Tulsa, Oklahoma, 90-110.

- Pomar Gomá L. and Cuerda Barceló J. (1979) Los depósitos marinos pleistocénicos en Mallorca. Acta Geológica Hispánica, 14, 505-513.
- Pross, J. and Klotz S. (2002) Palaeotemperature calculations from the Praetiglian/Tiglian (Plio–Pleistocene) pollen record of Lieth, northern Germany: implications for the climatic evolution of NW Europe. Glob. Planet. Chang., 34 (3), 253-267.
- Raffi S. (1986) The significance of marine boreal molluscs in the Early Pleistocene faunas of the Mediterranean area. Palaeogeogr. Palaeoclimatol. Palaeoecol., 52, 267-289.
- Ricci Lucchi F. (1986) Oligocene to Recent foreland basins of northern Apennines. In: Allen P.H. and Homewood P. (Eds.), Foreland Basins. International Association of Sedimentologists, Special Publication No. 8, International Association of Sedimentologists, 105-139.
- Roveri M. and Taviani M. (2003) Calcarenite and sapropel deposition in the Mediterranean Pliocene: shallow-and deep-water record of astronomically driven climatic events. Terra Nova, 15, 279-286.
- Royer C., Thébault J., Chauvaud L., Olivier F. (2013) Structural analysis and paleoenvironmental potential of dog cockle shells (*Glycymeris glycymeris*) in Brittany, northwest France. Palaeogeogr. Palaeoclimatol. Palaeoecol., 373, 123-132.
- Ruggieri G. and Sprovieri R. (1975) La definizione dello stratotipo del piano Siciliano e le sue conseguenze. Rivista Mineraria Siciliana, 151, 8-14.
- Ruggieri G. and Sprovieri R. (1977) A revision of Italian Pleistocene stratigraphy. Geologica Romana, 16, 131-139.
- Ruggieri G., Buccheri G., Greco A., Sprovieri R. (1975) Un affioramento di Siciliano del quadro della revisione della stratigrafia del Pleistocene inferiore. Boll. Soc. Geol. It., 94, 889-914.
- Ruggieri G., Rio D., Sprovieri R. (1984) Remarks on the chronostratigraphic classification of Lower Pleistocene. Boll. Soc. Geol. It., 103, 251-259.
- Sacco E. (1902) I brachiopodi dei terreni terziarii del Piemonte e della Liguria. Ed. Claused, Torino.
- Sarnthein M., Bartoli G., Prange M., Schmittner A., Schneider B., Weinelt M., Andersen N., Garbe-Schönberg D. (2009) Mid-Pliocene shifts in ocean overturning circulation and the onset of Quaternary-style climates. Clim. Past, 5, 269-283.
- Sarti G., Ciampalini A., Consoloni I., Cerrina Feroni A. (2007) I depositi del Pleistocene inferiore della bassa Val di Cecina (Toscana, Italia): ricostruzione stratigrafico-deposizionale e proposta di suddivisione in unità allostratigrafiche. Ital. J. Qua. Sci., 20, 151-162.
- Sarti G., Testa G., Zanchetta G. (2008) A new stratigraphic insight of the Upper Pliocene-Lower Pleistocene succession of Lower Valdarno (Tuscany, Italy). GeoActa, 7, 27-41.
- Scarponi D., Huntley J.W., Capraro L., Raffi S. (2014) Stratigraphic paleoecology of the Valle di Manche section (Crotone Basin, Italy): a candidate GSSP of the Middle Pleistocene. Palaeogeogr. Palaeoclimatol. Palaeoecol., 402, 30-43.
- Schöne B.R. (2013) Arctica islandica (Bivalvia): A unique paleoenvironmental archive of the northern North Atlantic Ocean. Global Planet. Change, 111, 199-225.
- Schöne B.R. and Surge D.M. (2012) Bivalve sclerochronology and geochemistry. In: Selden P.A. (Ed.), Treatise of Invertebrate Paleontology, Treatise Online 46, Part N Revised, Mollusca (Bivalvia). 1, Chapter 14, 1-24.

- Shackleton N.J., Backmann J., Zimmermann H., Kent D.V., Hall M.A., Roberts D.J., Baldauf J. (1984) Oxygen isotope calibration of the onset of ice-rafting and history of glaciation in the North Atlantic region. Nature, 307, 620-623.
- Sosdian S. and Rosenthal Y. (2009) Deep-sea temperature and ice volume changes across the Pliocene–Pleistocene climate transitions. Science, 325, 306-310.
- Steuber T., Rauch M., Masse J.P., Graaf J., Malkoč M. (2005) Low-latitude seasonality of Cretaceous temperatures in warm and cold episodes. Nature, 437, 1341-1344.
- Suess E. (1883–1888) Das Antlitz der Erde. F. Tempsky (Prague, Czech Republic; Vienna, Austria) and G. Freytag (Leipzig, Germany).
- Taddei Ruggiero E., Serio C., Raia P. (2019) On the validity of *Terebratula sinuosa* (Brocchi). Riv. It. Paleontol. Strat., 125(3), 631-636
- Thunell R. (1979) Pliocene Pleistocene paleotemperatures and paleosalinity history of the Mediterranean Sea, results from Deep Sea Drilling Project Sites125 and 132. Mar. Micropaleontol., 4, 173-187.
- Tiedermann R., Sarnthein M., Shackleton N.J. (1994) Astronomic timescale for the Pliocene Atlantic  $\delta^{18}$ O and dust flux records of Ocean Drilling Program site 659. Paleoceanography, 9(4), 619-638.
- von Leesen G., Beierlein L., Scarponi D., Schöne B.R., Brey T. (2017) A low seasonality scenario in the Mediterranean Sea during the Calabrian (Early Pleistocene) inferred from fossil *Arctica islandica* shells. Palaeogeogr. Palaeoclimatol. Palaeoecol., 485, 706-714.
- Ye F., Crippa G., Garbelli C., Griesshaber E. (2018) Microstructural data of six recent brachiopod species: SEM, EBSD, morphometric and statistical analyses. Data in Brief, 18, 300-318.
- Zaccaria M. (1968) Studi geologici sulle isole del Dodecaneso (Mare Egeo) VIII. Fauna Calabriana dell'Isola di Rodi. Riv. Ital. Paleontol. Strat., 74, 275-306.
- Zavatarelli M., Raicich F., Bregant D., Russo A., Artegiani A. (1998) Climatological biogeochemical characteristics of the Adriatic Sea. J. Mar. Syst. 18 (1), 227-263.

Manuscript received 10 March 2020; accepted 08 May 2020; published online 15 June 2020; editorial responsibility and handling by M.L. Pampaloni.